

# Indian Creek Master Plan March 30, 2022



















# **Project Kickoff**

August 2011



# Site Due Diligence

August - September 2021



# **Concept Development**

October – December 2021



### **Website Launch**

January 2022



# **Finalize Concepts**

March 2022



# **Draft Plan + Report**

*April – May 2022* 

#### **Outline of Report:**

- Project overview and goals
- Renderings and perspectives
- Description of key site features at each location
- Site plans
- Permitting details
- Preliminary cost opinions



# **Finalize Report**

June 2022



# **Presentation of Findings**

*June – July 2022* 





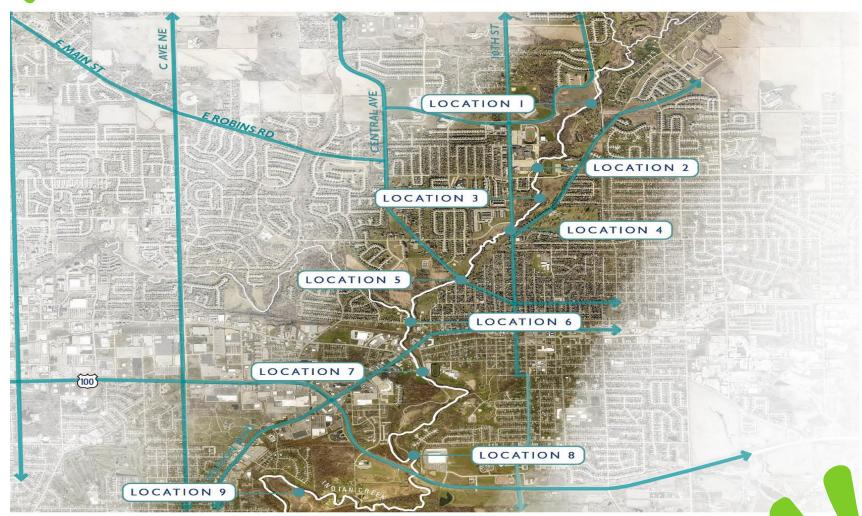














































































- STONE ACCESS
- B PEDESTRIAN BRIDGE
- © BLOCK SEATING
- D PAVED OVERLOOK
- SIGNAGE
- PAVED WALKWAY
- TREES
- NATIVE PRAIRIE
- INDIAN CREEK



































- STORMWATER WETLAND
- B FOREBAY
- OVERLOOK
- D STONE ACCESS
- PEDESTRIAN BRIDGE
- F OXBOW
- G PAVED PARKING LOT
  - PAVED WALKWAY
- BOARDWALK
- TREES
- NATIVE PRAIRIE
  - INDIAN CREEK























































- A PAVED PARKING (20 STALLS)
- B PLAYSCAPE (6,500 SF TOTAL AREA)
- O DETENTION BASIN (3,000 SF)
- O VEGETATIVE BUFFER
- E SIGNAGE
- F STONE ACCESS (2)
- G SITE ENTRY FEATURE
- H TRAIL CONNECTION
- PAVED WALKWAY
- TREES
- NATIVE PRAIRIE
- INDIAN CREEK



































- A PAVED PARKING (16 STAL\_S)
- B PLAYSCAPE
- C ART FEATURES
- D ENTRY FEATURE
- E SIGNAGE
- E CARRY DOWN ACCESS
- G BLOCK SEATING
- H STAGING AREA
- PAVED WALKWAY
- TREES
- NATIVE PRAIRIE
- INDIAN CREEK



































- PAVED PARKING
- B ACCESSIBLE FISHING OVERLOOK (-)
- C FUTURE ROAD
- D PLAYGROUND
- **E** BLOCK SEATING
- ENTRY FEATURE
- G RESTROOMS + TRAILHEAD
- (H) DAYLIGHT OUTLET?
- RIPARIAN BUFFER
- J FISHING POND (2.6 ACRES)
- (K) IN-STREAM HABITAT
- PAVED WALKWAY
- TREES
- NATIVE PRAIRIE
- INDIAN CREEK















































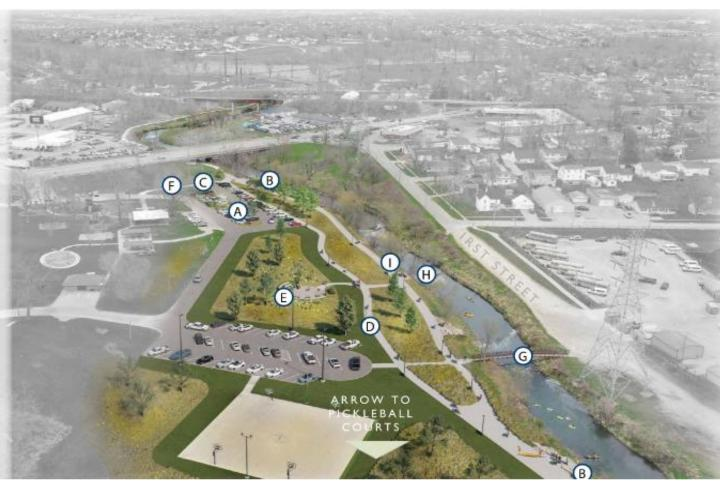








- A PAVED PARKING
- B CARRY DOWN ACCESS (2)
- © STAGING ACCESS
- O SECONDARY PATH
- E SEATING AREA
- ENTRY FEATURE
- G PEDESTRIAN BRIDGE
- H IN-STREAM FEATURE
- BLOCK SEATING
- PAVED WALKWAY
- MOWN GRASS
- NATIVE PRAIRIE
- INDIAN CREEK









































































- A PLAYGROUND
- B RESTROOMS
- © PAVED PARKING (30 STALLS)
- SHELTER
- **E** CARRY DOWN ACCESS
- FIRE PIT
- G BIKE RACKS
- (H) SEATING

STONE ACCESS

- PAVED WALKWAY
- TREES
- PRAIRIE
- INDIAN CREEK




































# Thank You!













